# Overview of GSI

### History

(year)

	Ministry of Popular Affairs• Home Ministry	Ministry of Public Works	Ministry of Defense • Army Ministry • General
1869	The Cadastral Map Section established in the Ministry of Civil Services to compile topographic maps and gather geographical data		Staff of the Imperial Army
1871		Surveying Department established in the Ministry of Public Works to triangulate Tokyo area	The Intelligence Group established in the Army Ministry, taking charge of geographical surveying and cartography
1874		Transferred the Surveying Department to the Home Ministry	
1875	Initiation of major triangulation by the Home Ministry		
1883			Initiation of first-order triangulation survey and first-order leveling
1884	Integration of the Home Ministry 's major triangulation project into the General Staff Office		The Survey Bureau established in the General Staff Office

The Survey Bureau became the Imperial Land Survey, which became the Land Surveying Department in the General Staff Office the following year.



Land Surveying Department (Tokyo)

891	Origin of the Vertical Control Network established in the General Staff Office in Miyakezaka, Tokyo
892	Origin of the Japanese Horizontal Control Network established in Azabu, Tokyo (center of the meridian circle of the Tokyo Observatory)
908	Launch of the development of 1:25,000 topographic maps
915	First order triangulation survey completed

1:50,000 topographic maps of entire Japan finalized

stry of Construction, and Ministry of Land, Infrastructure, Trar

The Geographical Survey Institute founded as an ancillary organ of the Home Ministry



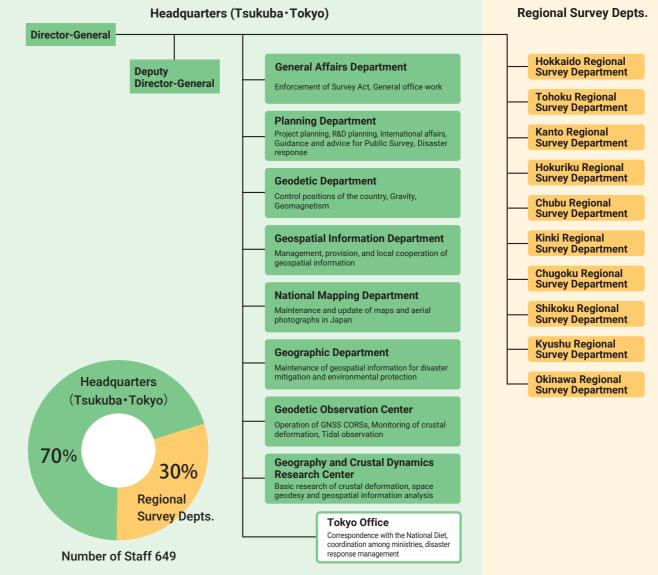
Geographical Survey Institute (Chiba, Chiba Pref.)

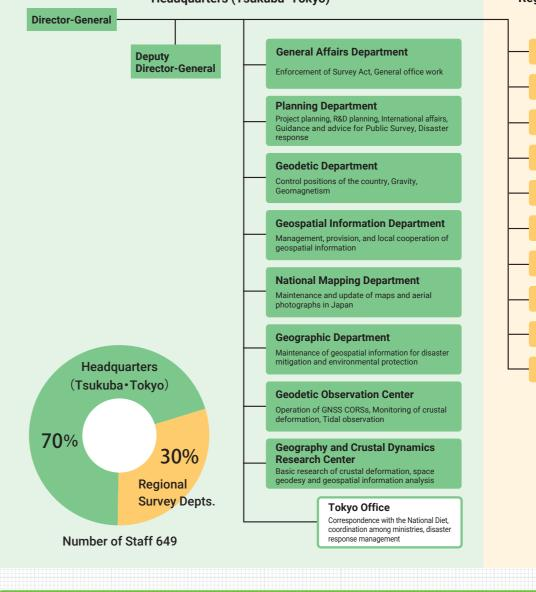
1948	The Ministry of Construction established, under which GSI is placed as an ancillary organ
10.40	The Owner Asharamatashad

1953 The Long-Term Plan for Basic Surveys publicly announced (from 1953 to 1962) Revised about every 10 years thereafter

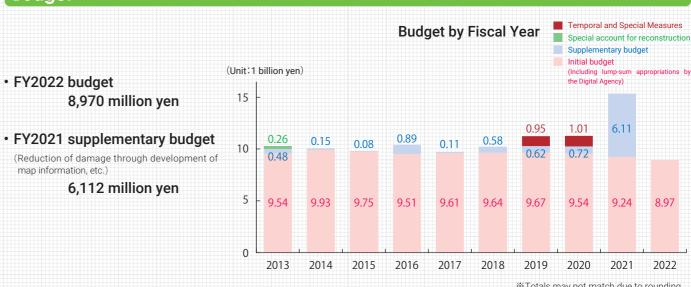
Participation in Antarctic research expedition

### Organization





## **Budget**



\*Totals may not match due to rounding.

Relocation from Chiba, Chiba Pref. to Meguro, Tokyo

Geographical Survey Institute (Tokyo)

GSI Headquarters (Tsukuba)

1:25,000 topographic maps completed (except for some remote islands)

GSI designated as the special organization of the Ministry of Construction

The Ministry of Land, Infrastructure and Transport established with GSI

The Survey Act revised (designed to promote the utilization of survey results),

The Basic Act on the Advancement of Utilizing Geospatial Information (NSDI

Numerical coordinates of Origin of the Japanese Horizontal Control Network

and Origin of the Japanese Vertical Control Network revised as a result of the

effects caused by the "2011 off the Pacific coast of Tohoku Earthquake Digital Topographic Map 25,000 and 1:25,000 topographic maps

completed nationwide, The Long-Term Plan for Basic Surveys

(Basic Geospatial Information 200,000) completed nationwide

The Science Museum of Map and Survey welcomed one million visitors

Cabinet decision was made to Basic Plan for the Advancement of

as one of its special organization, GSI nominated as a designated administrative organ under the Disaster Countermeasures Basic Act. Revision of Survey Act (Adoption of the World Geodetic System)

Launch of nationwide GPS continuous observation

Opening of the Science Museum of Map and Survey

Nationwide GNSS CORS network completed

Launch of Digital Japan Web System (current GSI Maps) Digital Map 25,000 published (National Geospatial Data Framework)

The Coordinating Committee for Earthquake Prediction established

The Japanese name of the Geographical Survey Institute,

Chirichosaio, changed to Kokudochiriin

VLBI facility installed

Act) promulgated

announced (from 2014 to 2023)

Tokyo Office was established

Ishioka VLBI observing facility established

Digital Topographic Map 200,000 and Digital Map

Utilizing Geospatial Information (4th Term)

Launch of Precise geodetic network surveys

Relocation from Tokyo to Tsukuba, Ibaraki Pref.

1960

1974

1983

1984

1994

1996

2001

2002

2003

2007

201

2015

2019

2020